










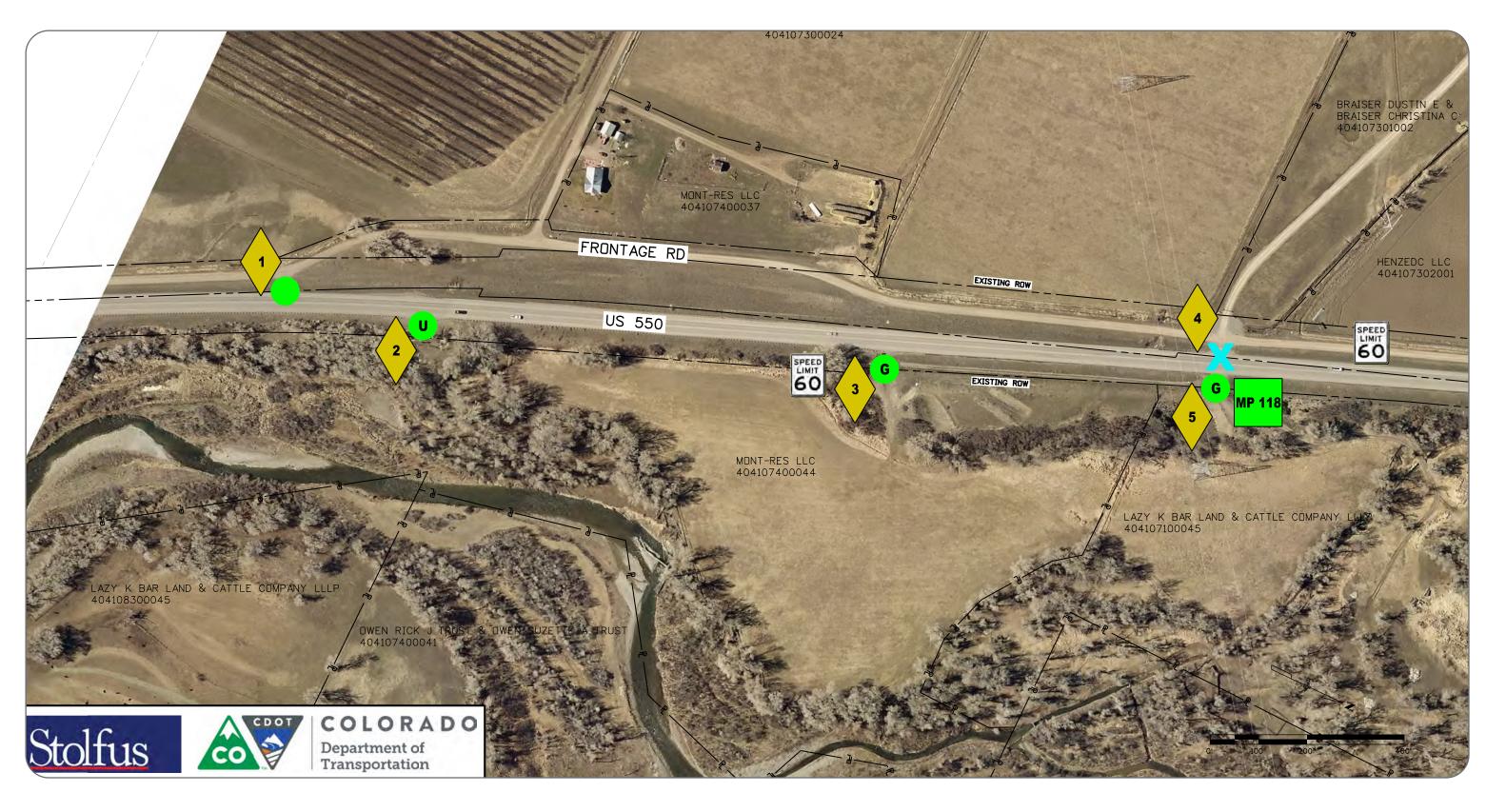
# WORK THAT HAS OCCURRED SINCE COMPLETION OF THE US 550 TRAFFIC AND SAFETY IMPROVEMENTS STUDY





# HOW DID WE GET HERE?

- Applying interim Access Control Plan with this project
- Conducted analysis for wildlife fencing



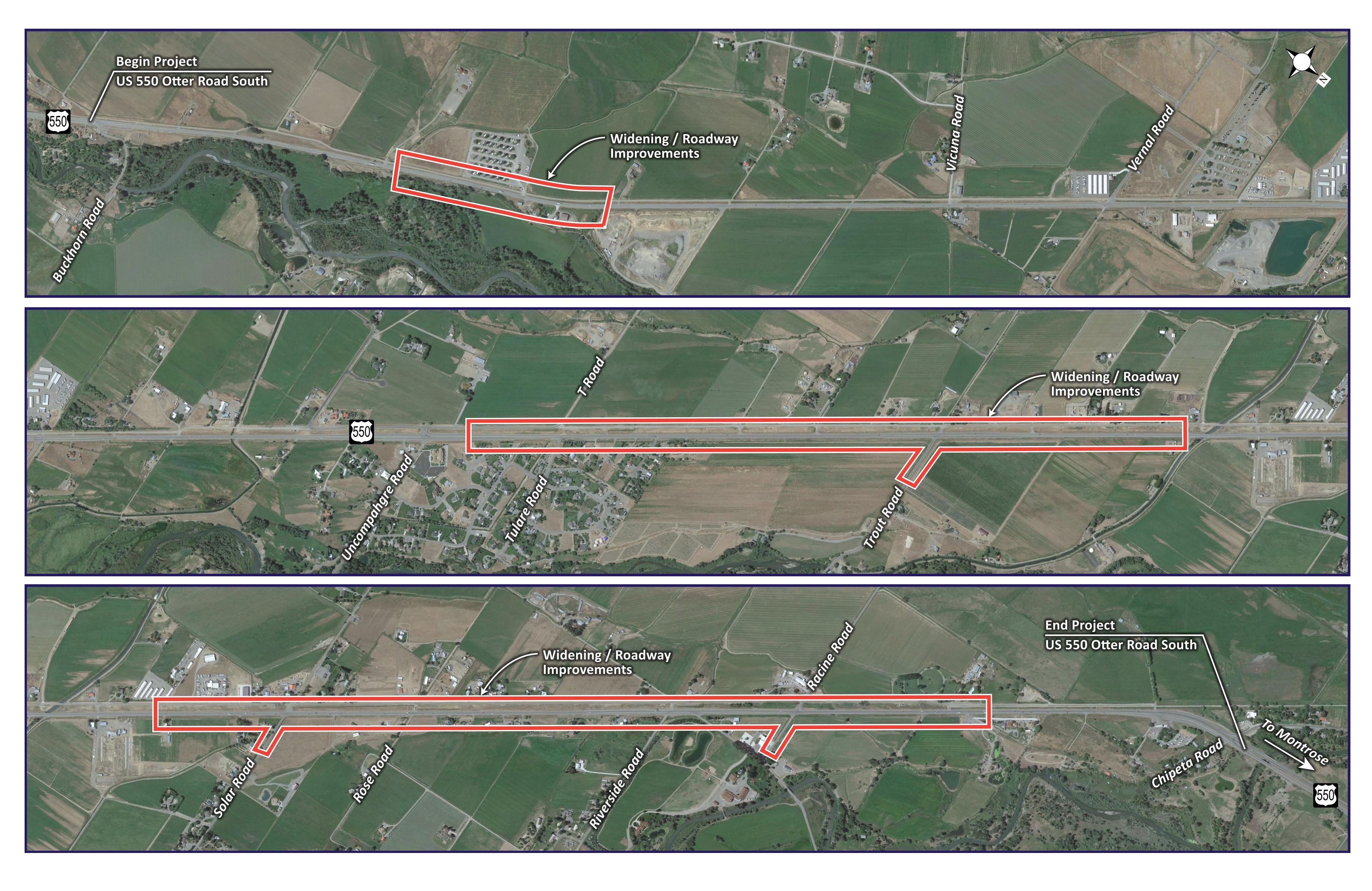




US 550 Otter Road Project is incorporating the following improvements:

- Traffic Operations
- Safety Improvements
- Access Closures
- Intersection Improvements



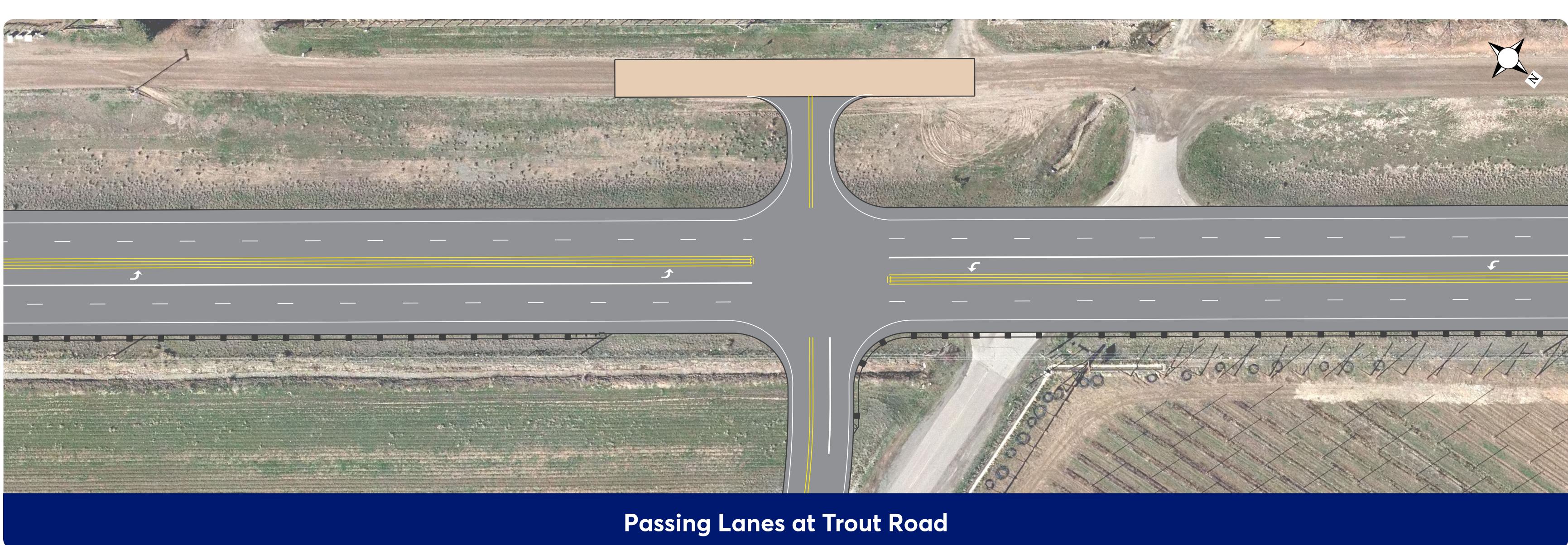


# PROJECT AREA



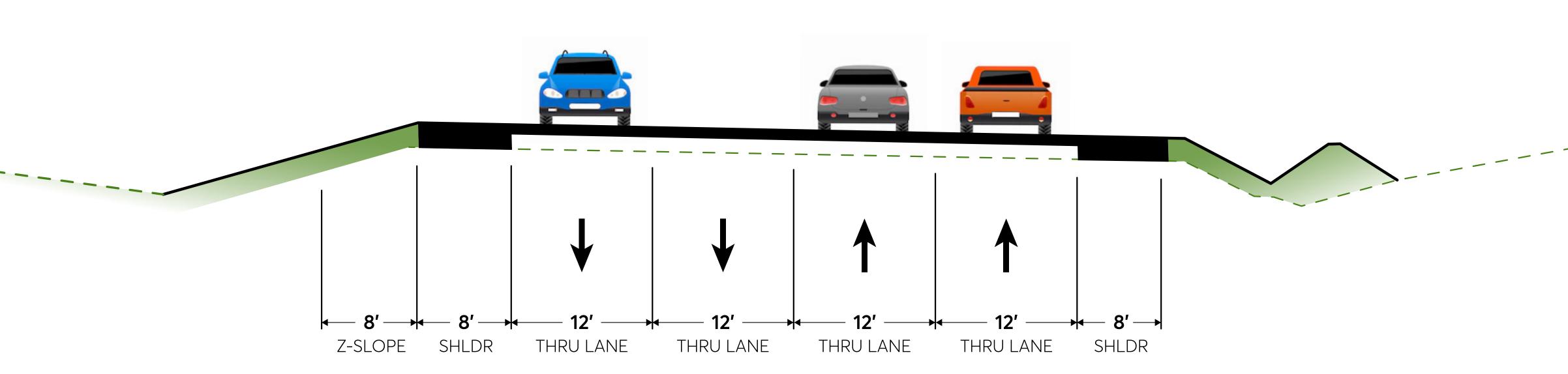






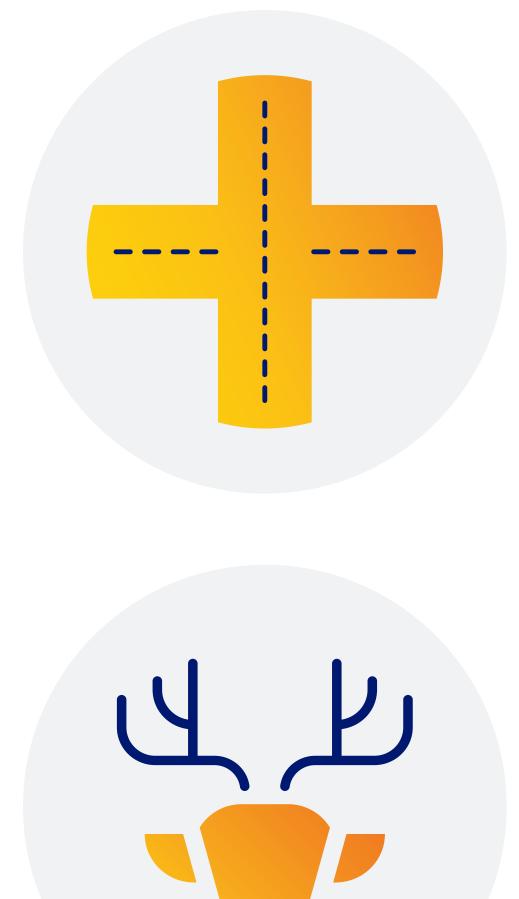
## EXAMPLE **CROSS SECTION** Passing Lanes at Trout Road

# FINAL ROADWAY DESIGN











Traffic Improvements with Passing Lanes and Additional Turn Lanes



**Controlled Access to Private Properties** 

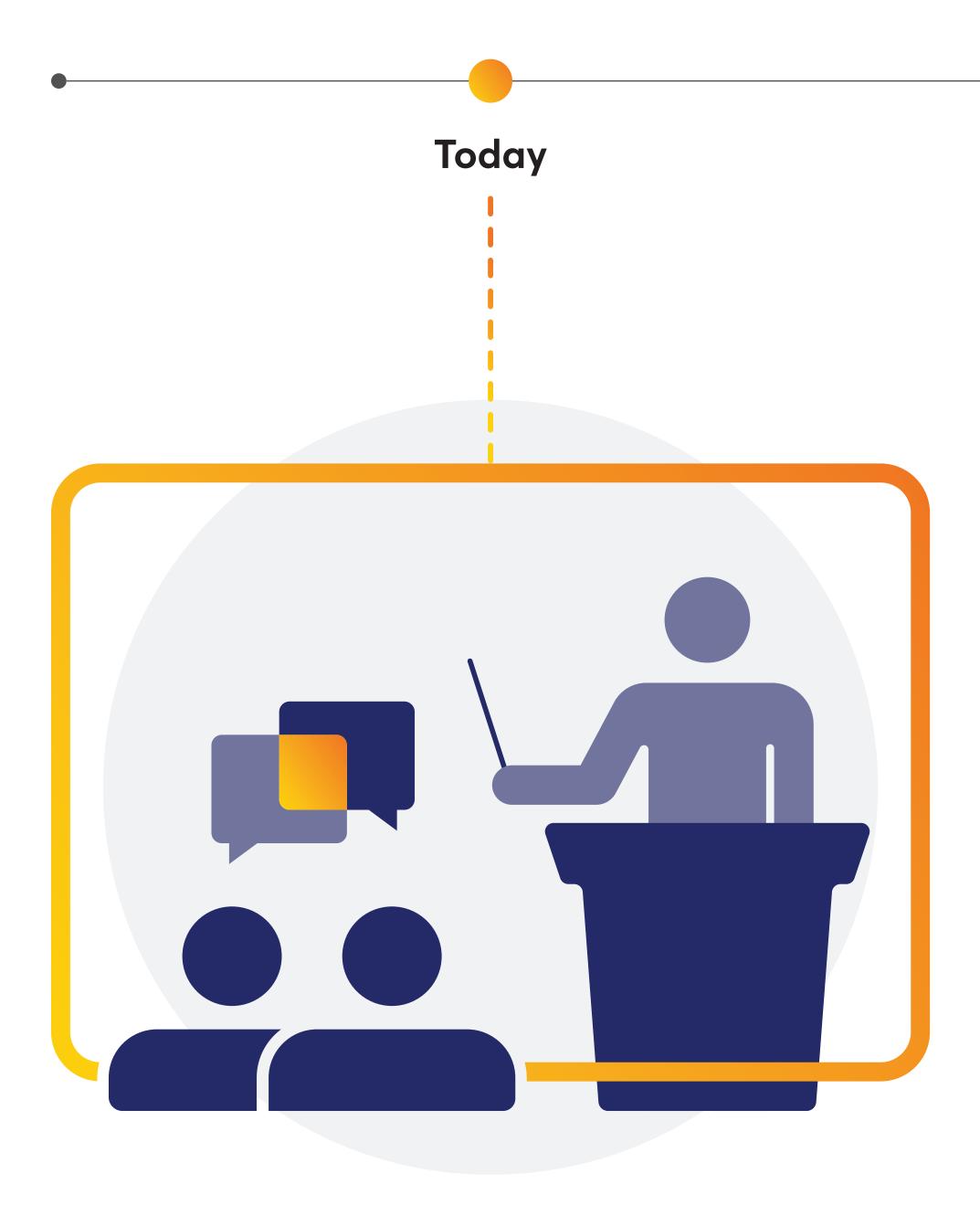


Realignment of Racine, Solar, and Trout to Make Intersections Safer

Safety Benefits with New Wildlife Fencing on the South Section Near County Line







## **AUGUST 11TH** Public Open House




## **US 550 TIMELINE**



US 550 Roadway Improvements, and Side Roads







End of Construction

We understand construction is tough on our neighbors and drivers, which is why we're doing everything we can to minimize impacts and keep you informed.

# **ACTIVITIES YOU MAY ENCOUNTER DURING US 550 CONSTRUCTION**



Slow Driving Conditions

### THANK YOU FOR YOUR PATIENCE

# WHAT TO EXPECT





Construction Materials

Heavy Machinery



Our approach to the project includes scheduling work during daytime hours and keeping US 550 open to traffic, minimizing lane closures as much as possible.







Dust, Noise, and **Vibrations Near** the Work Area





## LEARN MORE, ASK QUESTIONS, AND SHARE YOUR FEEDBACK codot.gov/projects/us550-otterroadsouth

# 





